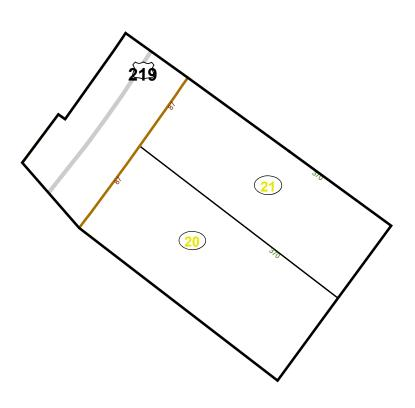


229




#### WV LEGISLATIVE REGULATION TITLE 189 SERIES 2009

### Disclaimer

This tax map was compiled for puposes of taxation from available record evidence and has not been field verified. This map is not a valid survey plat and the data on this map does not imply any official status to such data. The State of West Vrginia and county assessor's office assume no liability that might result from the use of this map.

### Restrictions:

All finished tax maps created under the provisions of legislation are the property of the county assessors who created them and the reproduction, copying, distribution, sale, or lease of such tax maps or copies thereof without the written permission of the respective county assessors is prohibited by law.

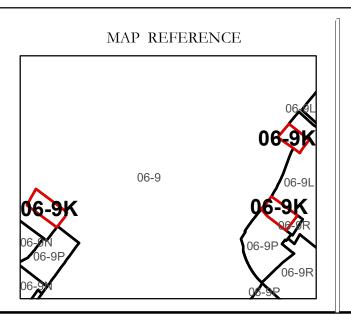


# Corporation line District line County line State line Property Line Right of Way Railroad Lot line Legend River Deed lot number (25) Parcel or index number Parcel acreage 5.23 Ac Parcel acreage Lot line

Road Centerline

## Revisions

Revised 04/01/2012 By Greenbriier County GIS Office Revised 01/26/2023



### GREENBRIER COUNTY - WEST VIRGINIA

Office of Assessor

For Tax Purposes Only

Fort Spring

Map: 06-9K

Date: 1/31/2024

**SCALE:** 1 inch = 100 feet