FOR TAX PURPOSES ONLY Prepared By: Ralph Layton Grant County Assessor

	Legend	
Property Line		Original Lot Line
Road Right of Way		Lot Number
Corporation Line		Parcel Number

District Line


County Line

Legend Original Lot Line Lot Number

----- Water

----- Railroad

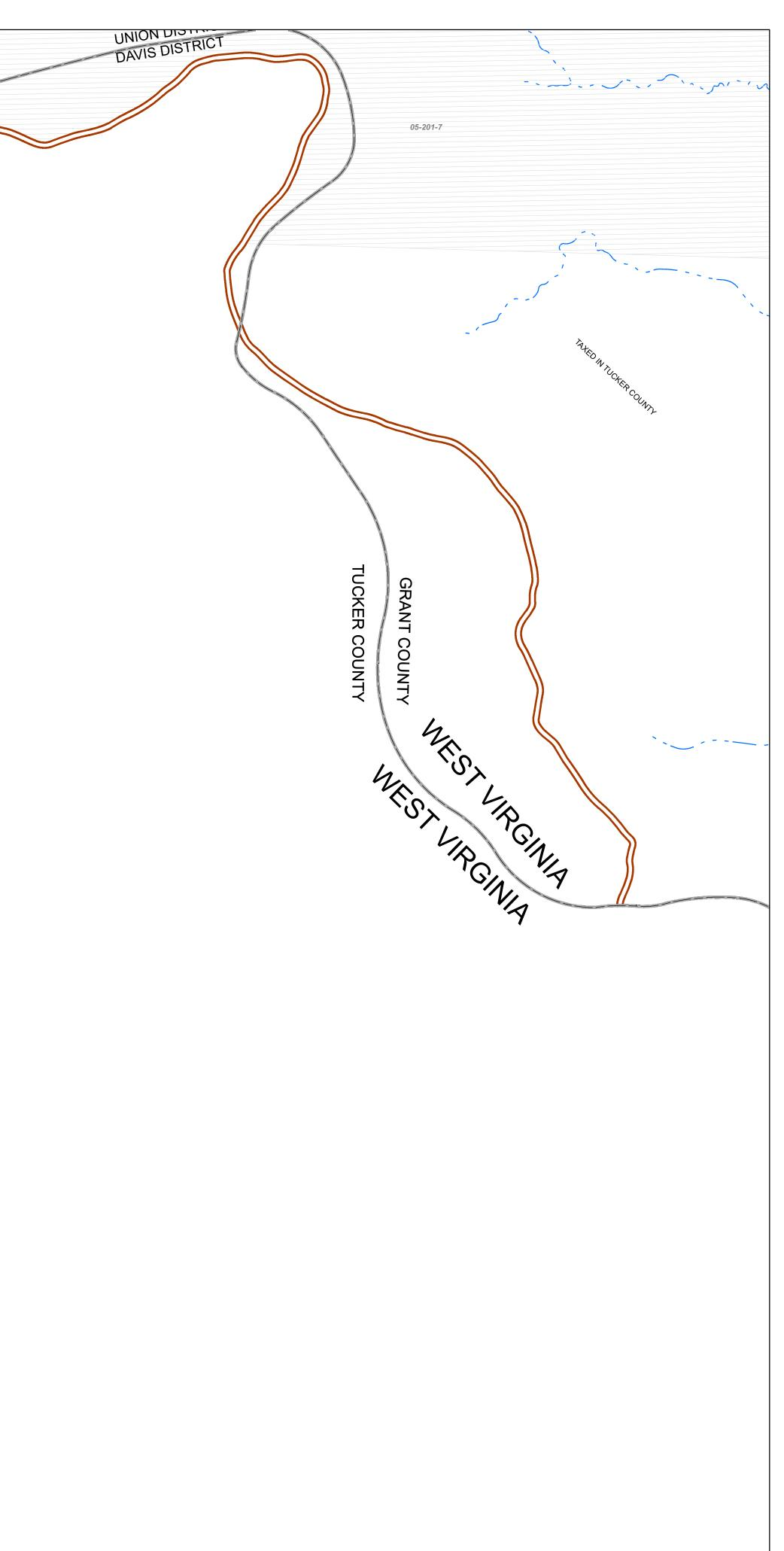
(15) (99) ______

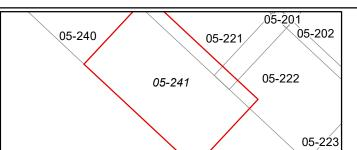


1 Revised 10/1/16	9	17	
2 Revised 01/28/2022	10	18	
3 Revised 01/18/2024	11	19	
4	12	20	
5	13	21	
6	14	22	
7	15	23	
8	16	24	

STATE OF WEST VIRGINIA COUNTY OF GRANT

Office of Assessor







UNION Map: 241 Date, Aerial Photography: 2015 Date, Map: 1/26/2024 Scale: 1 " = 400 '